

Cat Rescue Center

Belinda Gong
The University of Auckland
Bachelor of Architecture Studies



Courtyard



Center



Space



SITE ANALYSIS



Project Area
Perimeter: 380.3 m, Area: 9,003.8 sqm

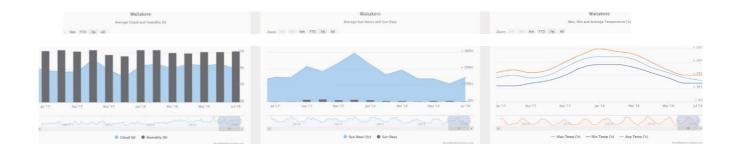


Catchment-Figure ground Low density residential area



Connection
Connecting with 2 main road: Waitakere Rd
& Township Rd
Waitakere
Average Cloud and Humidity

Points of View High greenary coverage Cloud and Humidity Sun and sun Days Max. Min Afferrage (emperal dute



STRENGTH

Wind Rose

Main Flow Direction

Waitakere Average Sun Hours and Sun Days

Waitakere

Main flow direction is from the south of the site

Distance from CBD

- The surrounding environment of the site has high greenary coverage
- The site as a rural area which has the low density residential area surround it, high visibility all around the site and low noisy level
- Low density of surrounding buildings and the height of buildings are not higher than 8 meters, which allows the better sunlight on the site
- Away from Auckland city distance: 15.6km, approximately 30 40 mins driving
- Lack of public transportation WEST Swanson train + Bus 146, approximately Ihr 30mins

WEAKNESS



Max, Min and Average Temperature

Contour Map SITE PHOTO







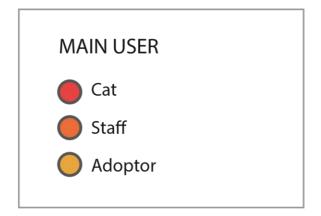


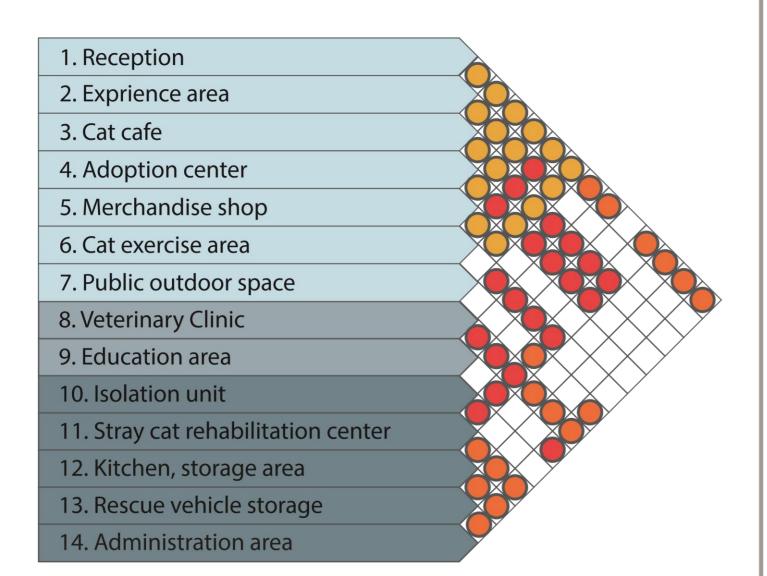


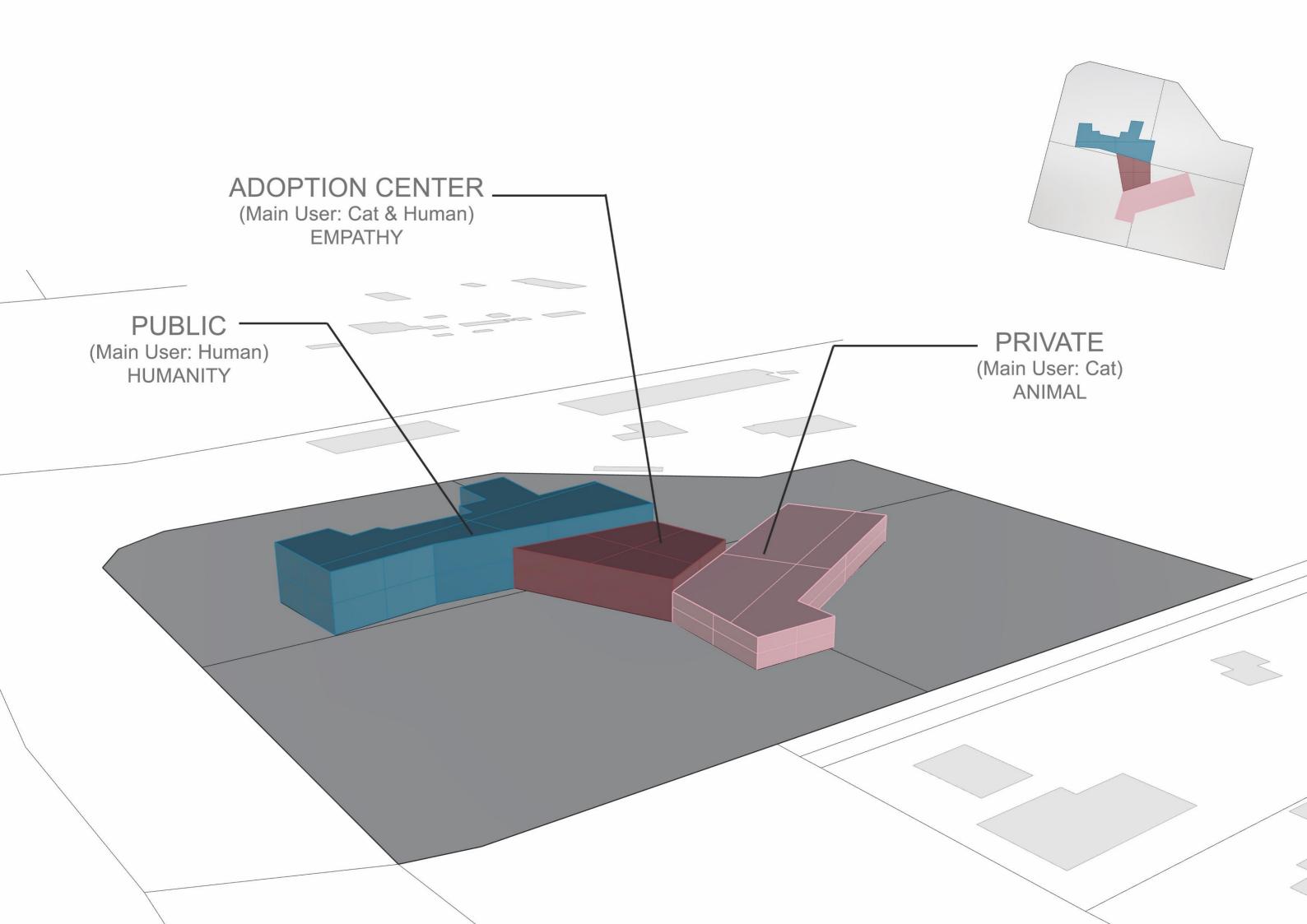
MATRIX / BUBBLE DIAGRAM

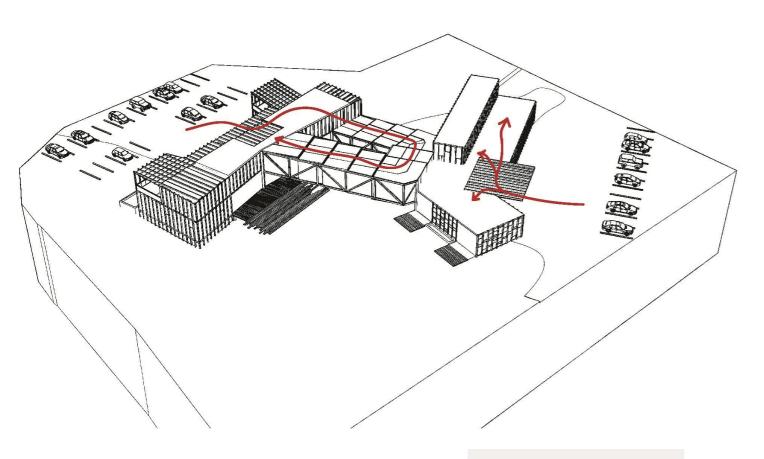
SPACE PRIVACY LEVEL Public Semi-public

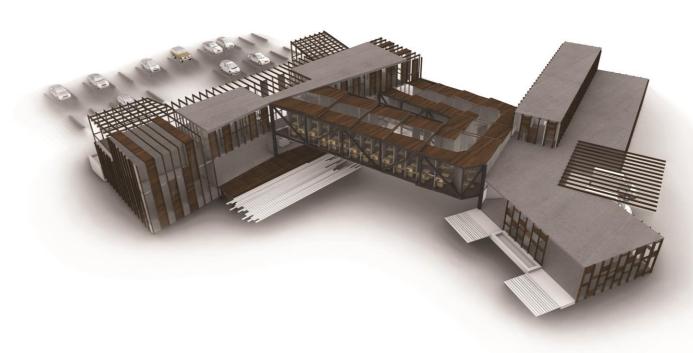
Private



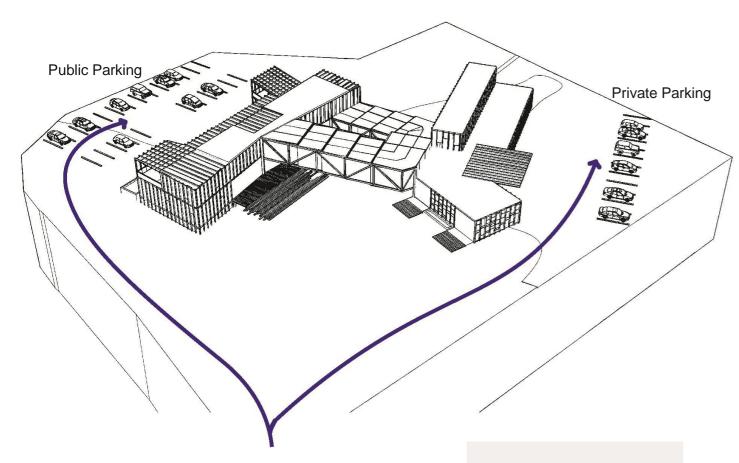







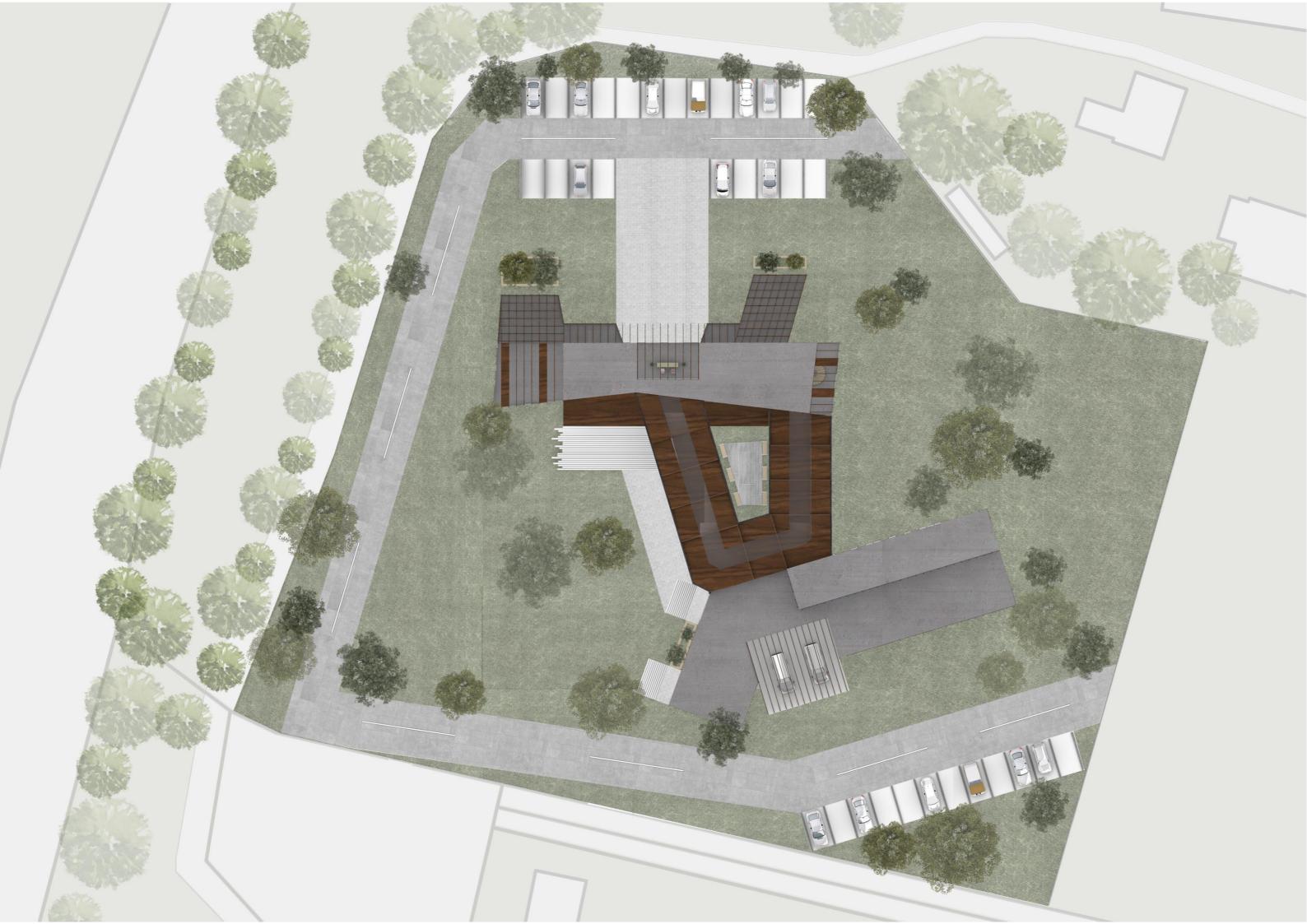


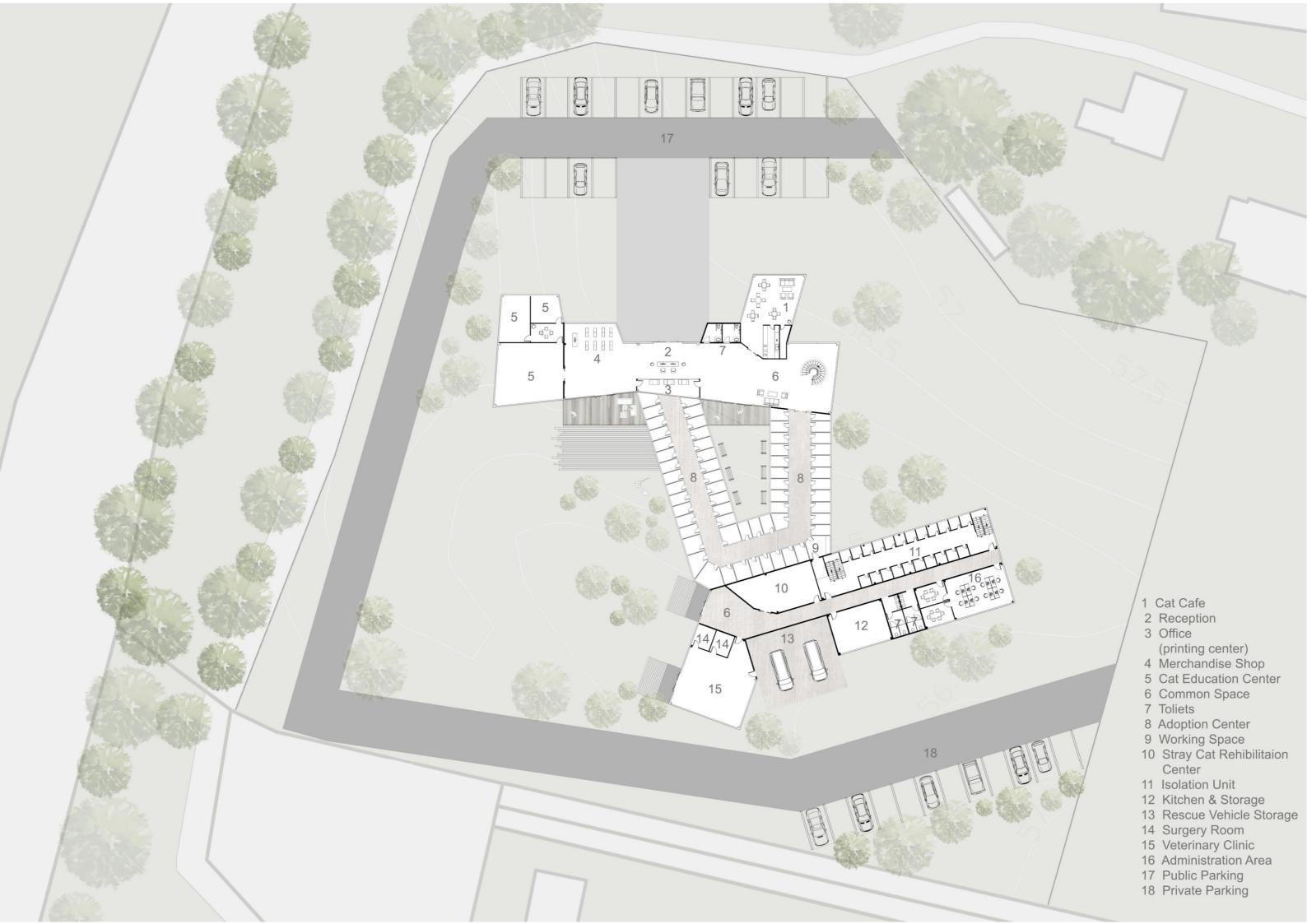
Circulation Diagram

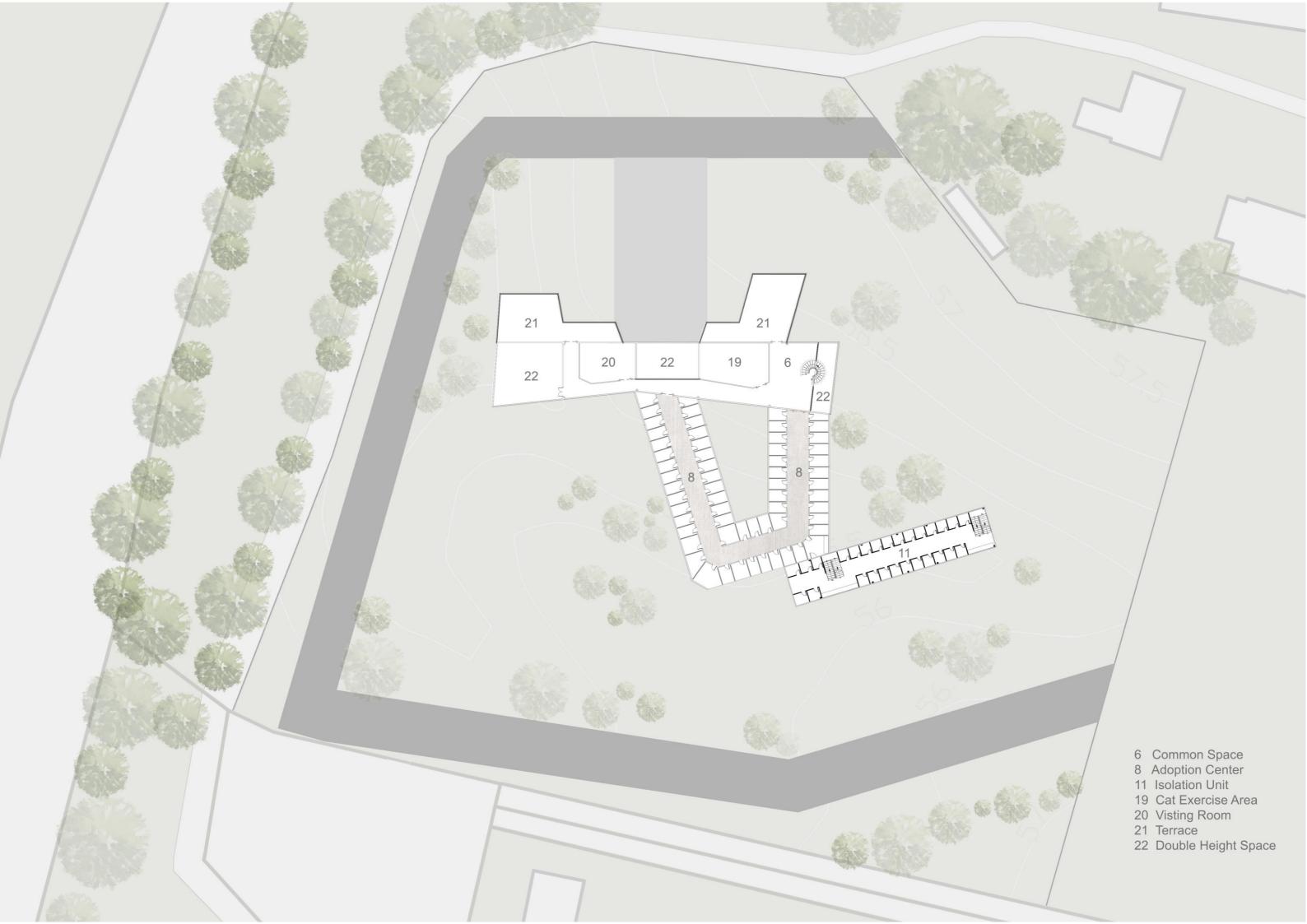




Driveway Diagram











South Elevation

Section AA



Section BB

